



Callander Associates

**9** 

### International Cricket Ground - Feasibility Study

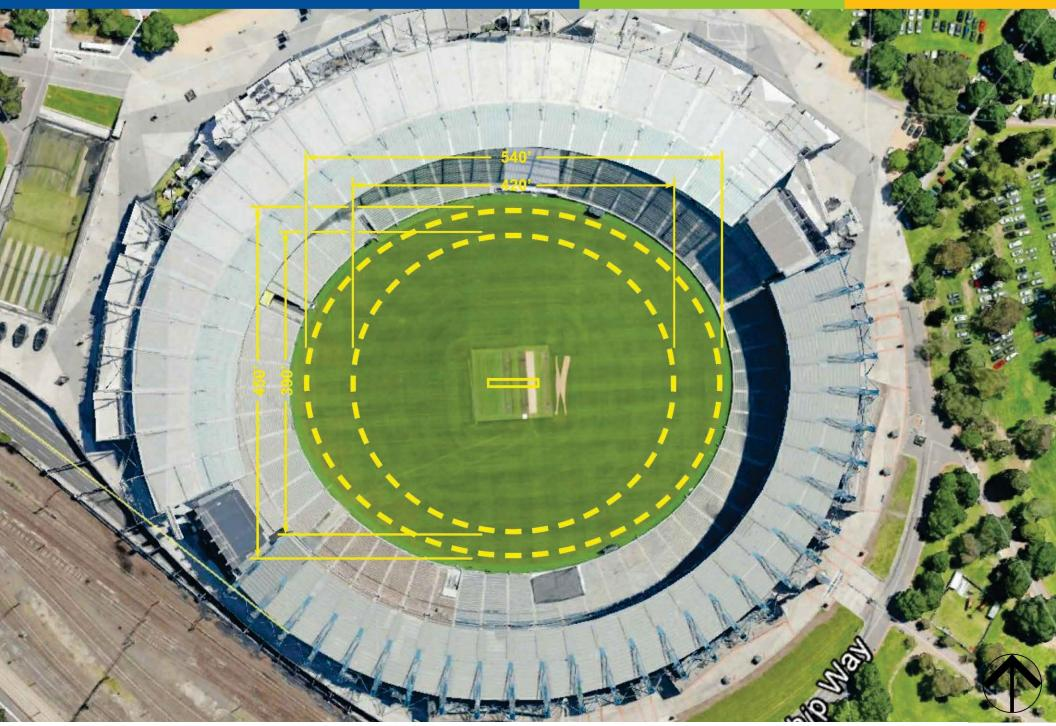
Presented to City of Cupertino Recreation & Community Services December 20, 2017

## Project Purpose

- Identify required playing area, supporting facilities, spectator seating and accessibility to support International Cricket facility
- Identify from City's inventory of parks and schools the most suitable site(s), if any
- Identify existing uses that would be displaced


# Melbourne Cricket Ground

Melbourne, Victoria, Australia



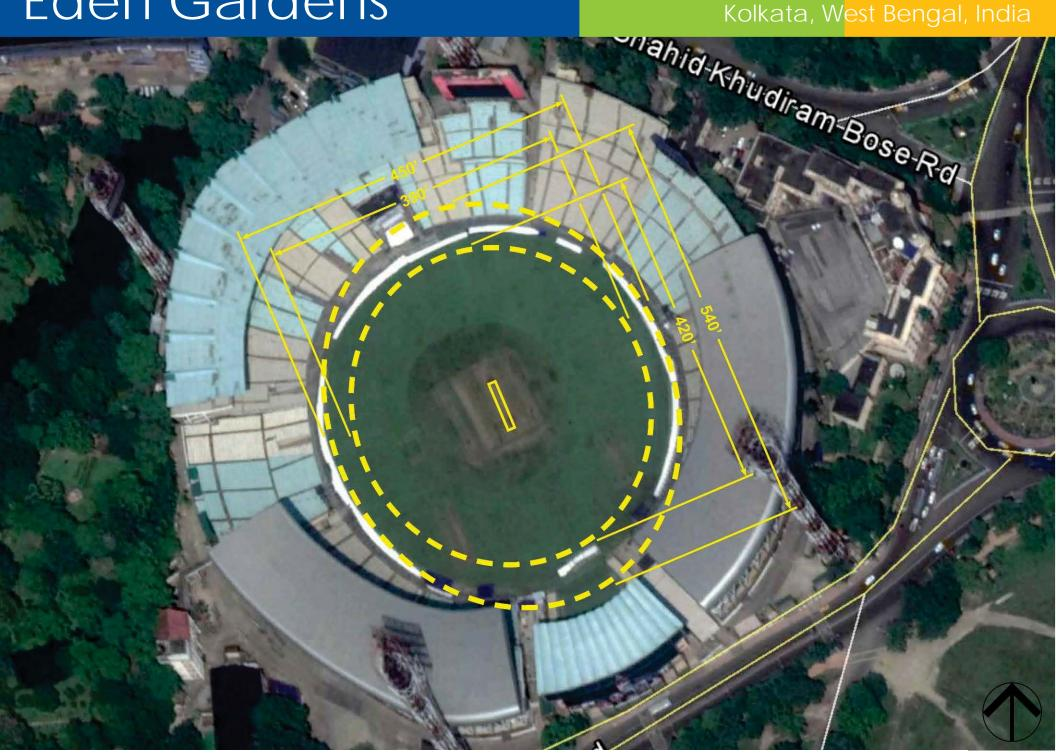
## The Oval

### Kennington, London<mark>, United Kingdom</mark>



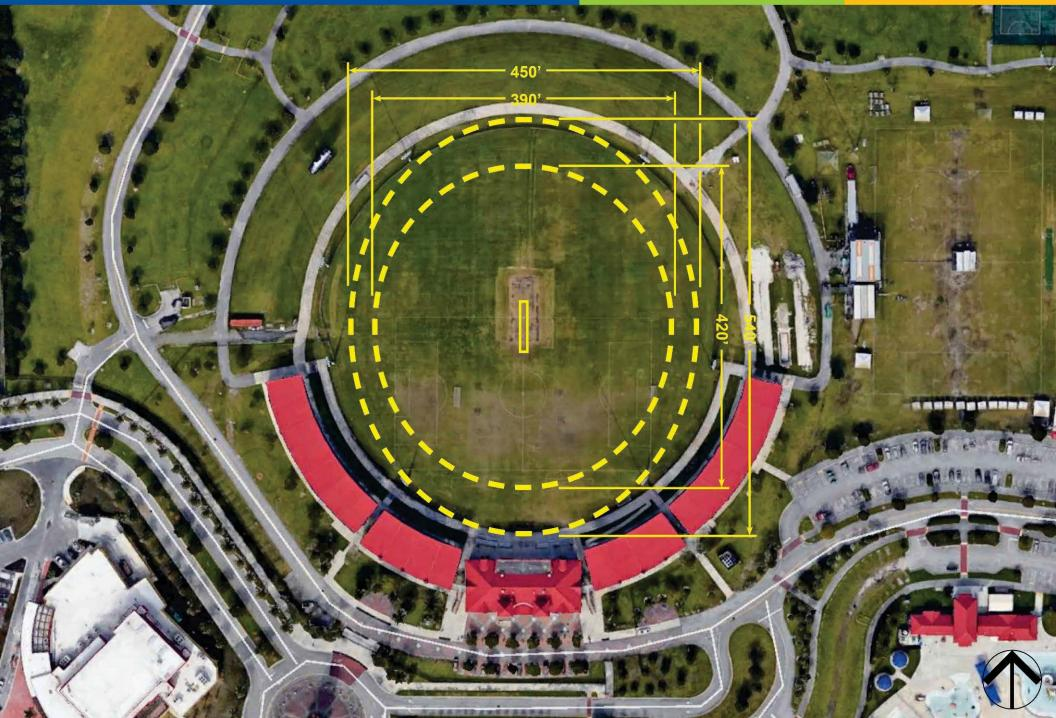
## Eden Gardens

### Kolkata, West Bengal, India



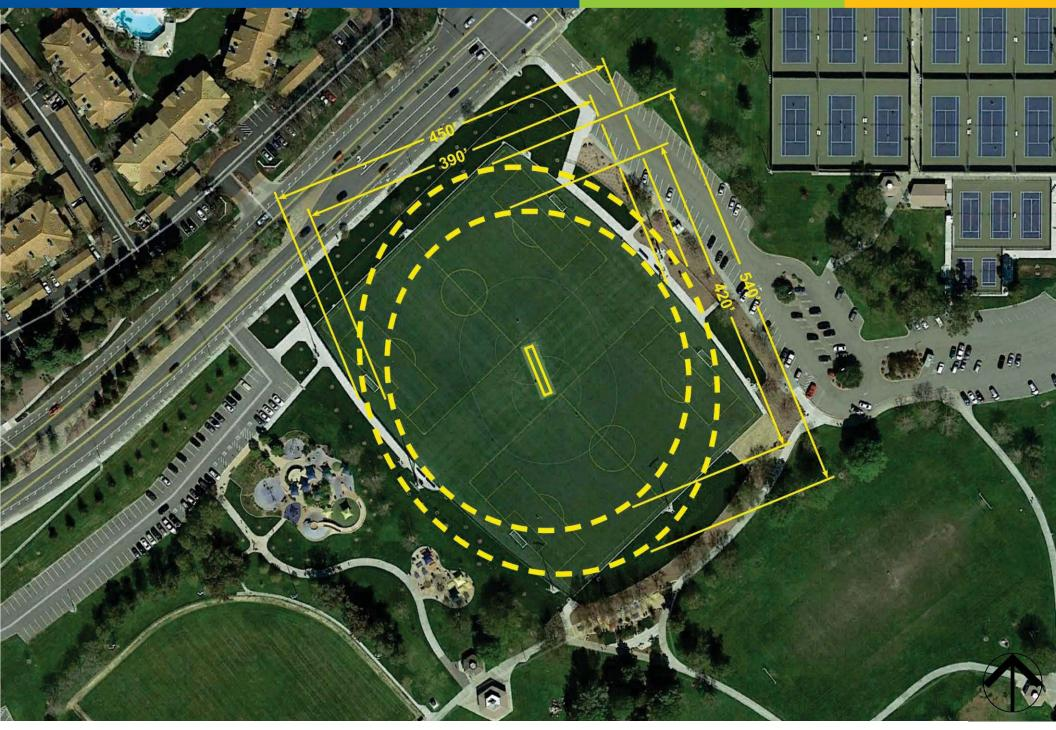
# Central Broward Regional Park

Lauderhill, Florida



## Fremont Cricket/Soccer Fields

Fremont, CA





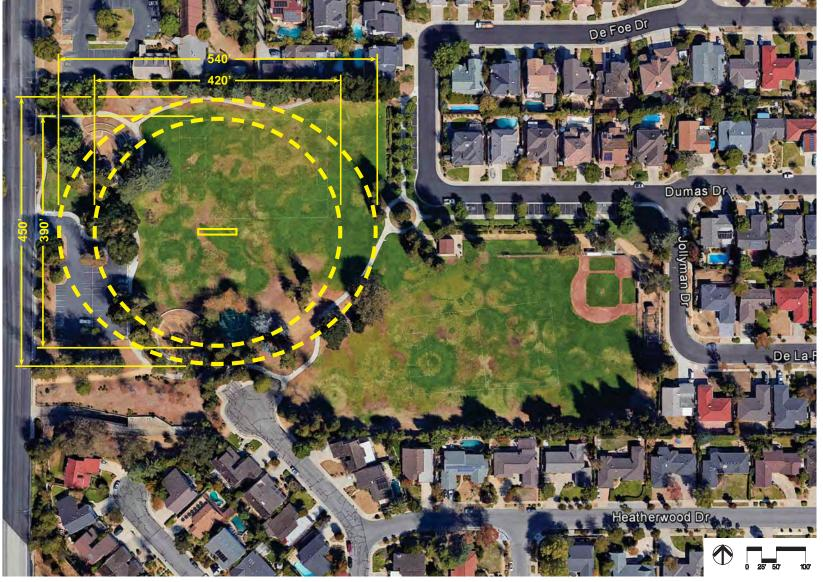
### **CREEKSIDE PARK**



CRICKET FEASIBILITY STUDY CITY OF CUPERTINO

December 20, 2017

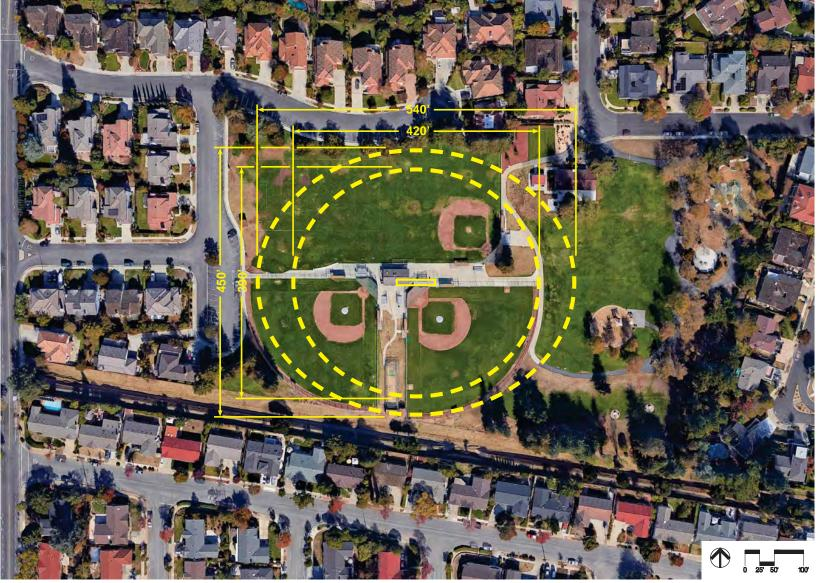
### **JOLLYMAN PARK**





CRICKET FEASIBILITY STUDY CITY OF CUPERTINO

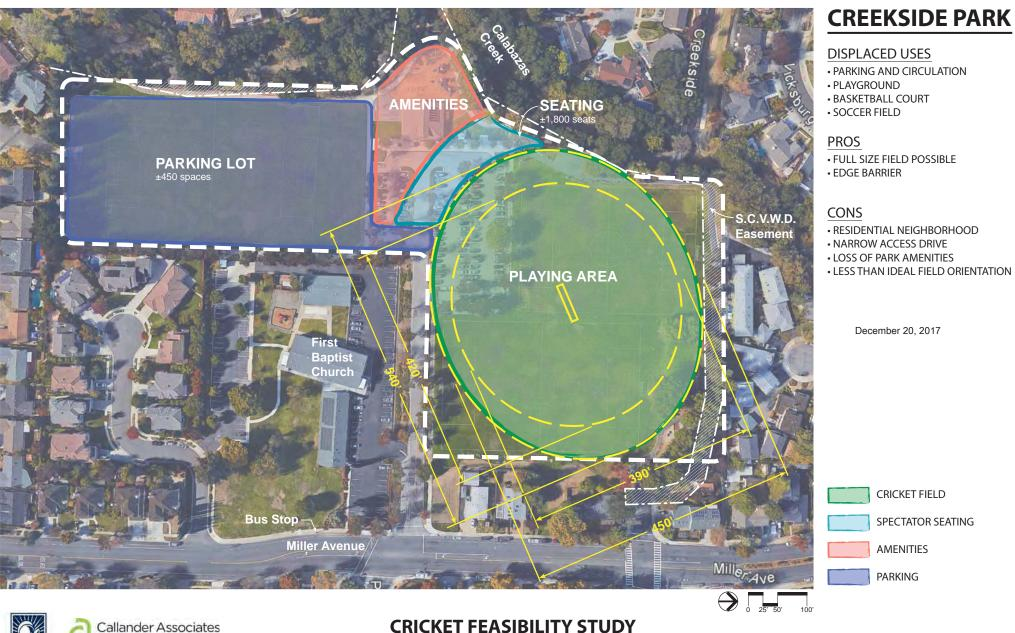
**WILSON PARK** 





CRICKET FEASIBILITY STUDY CITY OF CUPERTINO

December 20, 2017



### Callander Associates

CUPERTINO

CITY OF CUPERTINO



#### **JOLLYMAN PARK**

#### DISPLACED USES

• FULL SIZE FIELD POSSIBLE

- RESIDENTIAL NEIGHBORHOOD
- LOSS OF PARK AMENITIES
- LESS THAN IDEAL FIELD ORIENTATION
- LOSS OF MATURE TREES

December 20, 2017 17065\_SizingStudy\_large.indd



#### **CRICKET FEASIBILITY STUDY**

**CITY OF CUPERTINO** 



**CRICKET FEASIBILITY STUDY** 

**CITY OF CUPERTINO** 

Callander Associates

6

CUPERTINO

#### **WILSON PARK**

- DISPLACED USES
- BASEBALL FIELDS
- RESTROOM/CONCESSION
- PARK CIRCULATION
- PLAY AREAS

#### PROS

• FULL SIZE FIELD POSSIBLE

#### CONS

- LESS THAN IDEAL FIELD ORIENTATION
- TRAFFIC VOLUME IN NEIGHBORHOOD
- RESIDENTIAL NEIGHBORHOOD
- LOSS OF PARK AMENITIES





#### **Cricket Feasibility Study - Sites Comparison Matrix**

	Creekside Park	Wilson Park	Jollyman Park
Criteria			
Full Size Field?	Yes	Yes	Yes
Spectator Capacity	<2,000	<2,000	<2,000
Parking Capacity	<500	<500	<500
Existing Parking Spaces	106	182	76
Distance from Freeway	1 mi from HWY 280	1 mi from HWY 280	1.2 mi from HWY 85
Distance to Bus Route	0.1 mile	0.5 mile	0.5 mile
Field Orientation	Northeast-Southwest	East-West	Northwest-Southeast
Service Road to Accommodate Traffic	Med	Low	Med
Existing Edge Barrier	Yes	No	No
Adjacent Land Uses	Single Res., Multi Res., Church, Creek	Single Res., Creek	Single Res., Church
Displaced Uses:			
Soccer Field	Yes - 3	Yes - 1	Yes - 1 to 2*
Baseball Field	Other **	Yes - 3	No
Basketball Court	Yes - 1	No	Yes - 1
Playground	Yes-1	Yes - 2	Yes - 2
Pathways	Yes	Yes	Yes
Buildings	No	Yes - 1	No

\* Displaces the west soccer field and encroaches on the east soccer field

\*\* Displaces a baseball backstop / practice area



**CRICKET FEASIBILITY STUDY** 

CITY OF CUPERTINO